

VOLUME 31, NO. 1 SPRING 2008

REGIONAL FOCUS

LCOG Senior Landscape Architect Receives ORPA Award



Jeff Krueger (LCOG) received an award from the Oregon Recreation and Park Association Natural Resource Section under the category of Outstanding Contribution to the Natural Resources Field on October 15, 2007.

Jeff has helped local governments in the Eugene-Springfield metropolitan area with diverse natural resource planning efforts, from longrange, multi-juridiction plans to individual site restoration plans. His work includes project management for the Rivers to Ridges Regional Parks and Open Space Plan, a long-range planning document that has set the framework for the next twenty years of natural resources land protection in the Eugene-Springfield area. Jeff has also been the lead author of several sitespecific management plans including the Wild Iris Ridge Management Plan, Coyote Prairie Jeff Krueger (left), Lane Council of Governments Senior Landscape Architect, at the ORPA Conference. Eric Wold, City of Eugene Parks and Open Space Natural Resource Manager, presented the award.

Wetland Mitigation Plan, and Dragonfly Bend Wetland Mitigation Plan. These management plans have been implemented successfully. The cohesive, ecologically sound, and easy to read plans that Jeff created were a key reason for the projects' successes.

Jeff is currently serving as project manager for an EPA-funded research project on site preparation techniques for wetland restoration projects, the Ridgeline Area Vision and Open Space Plan, and the Coburg Wetland Habitat Enhancement Plan. PLEASE HELP LCOG SAVE PAPER

Let us know if you prefer to receive the **REGIONAL FOCUS** electronically.

THIS ISSUE

- 2 Director's Desk
- 3 LCOG Appreciation Dinner Welcome Back Mark Shrives
- 4 A (Brief) Tale of Four Cities Staff Profile - Bob DenOuden
- 5 Graffiti Reporting Center Applied GIS and Data Services
- 6 Demographic Information Park Place Building
- 7 Sharing in the Dream PSCC 2008 Report Card
- 8 Project Homeless Connect
- 9 RLID Development News
 - It's How We Get There That Matters—A Citizen's Guide to Transportation Planning
- 10 New Site Coordinators at Four Senior Meals Program Sites
- 11 Southern Willamette Valley Groundwater Management Oregon Planning Institute



George Kloeppel LCOG EXECUTIVE DIRECTOR

MEMBER AGENCIES **CITY OF COBURG** CITY OF COTTAGE GROVE **CITY OF CRESWELI CITY OF DUNES CITY CITY OF EUGENE CITY OF FLORENCE CITY OF JUNCTION CITY CITY OF LOWELL CITY OF OAKRIDGE CITY OF SPRINGFIELD CITY OF VENETA CITY OF WESTFIR** EMERALD PEOPLE'S UTILITY DISTRICT **EUGENE WATER & ELECTRIC BOARD** FERN RIDGE LIBRARY DISTRICT LANE COMMUNITY COLLEGE LANE COUNTY LANE EDUCATION SERVICE DISTRICT LANE LIBRARY DISTRICT LANE TRANSIT DISTRICT PORT OF SIUSLAW SCHOOL DISTRICT 19 SCHOOL DISTRICT 4J SCHOOL DISTRICT 52 SCHOOL DISTRICT 68 SIUSLAW VALLEY FIRE DISTRICT WESTERN LANE AMBULANCE DISTRICT WILLAMALANE PARK & RECREATION DISTRICT

Director's Desk

Jurisdictional Similarities and Differences Still Call for Collaboration

One of the truly exciting, and yet challenging, aspects of working for a regional organization with our diverse array of member governments is the fact that local needs and expectations differ. This dynamic is exciting because diversity of outlook refreshes and informs the work of the agency. It demands tolerance and receptivity to different ideals. It is challenging for exactly the same reasons.

On February 23, I had the opportunity to attend a Saturday morning League of Women Voters-sponsored workshop that focused on the similarities and distinctions between the approaches and visions of the two largest cities of our region—"Springfield and Eugene, Shared Attributes, Shared Borders: What separates and what joins the two cities?"

The substantive insights of the six panelists at the workshop have been reported in the press and do not need much elaboration here-except to affirm the obvious reality that space, demographics and history shape our outlook and our dreams, both as individuals and as communities. Indeed, the two cities differ from one another by virtue of their civic styles and their needs. But too easily missed is the important fact that there exists a long and successful history of substantial cooperation between the two cities, the benefits of which have served well the interests of citizens. The listing of shared interests and partnership is long, ranging from public safety, waste management, and planning through economic development and the use of technology. And yet, there are aspects of civic life where approaches will be significantly different.

That pattern of similarity and difference, of common interest and self-interest, is everywhere. It is a part of life. It is a part of the balancing that each of us does every day. Moreover, the phenomenon that unites and, at the same time, separates Eugene and Springfield is at play in all of our intergovernmental relationships, in this region and elsewhere. The distinct viewpoints held in communities are natural and healthy. Sometimes, however, they emerge in ways that cause uncertainty and tension. Of course the "trick" is to find that most enlightened point of balance between a joint-venture and independence.

Not every public enterprise is perfectly suited for collaboration and partnership. But a large proportion of local government endeavors can be enhanced by surveying the experience and learnings in other communities, analyzing both the successes and mistakes of others, and by seeking joint-ventures when they make sense. In my view, that is precisely what a council of governments can do. Without sacrificing jurisdictional independence or autonomy, collaboration—if only at the fact-finding level—is likely to serve the public interest.

Working through the council of governments, twenty seven independent units of local government in this region have found ways to stretch limited resources and serve the public interest without sacrificing their sovereignty.



Michael Dubick, Bill VanVactor, Terry McDonald, Honored at LCOG Appreciation Dinner

Newood Display Fixture Manufacturing Praised for Economic Enhancement, United Front Named Outstanding Team

The Lane Council of Governments presented LTD Board member, former Creswell Mayor and LCC Board member Michael Dubick, with the Outstanding Elected Official award at LCOG's 2007 Appreciation Dinner, held on January 24 at LCC's Center for Meeting and Learning. More than 100 elected and appointed officials and active citizens from across Lane County attended the dinner, marking LCOG's 62nd year of service. Also honored were Bill VanVactor, retired Lane County Administrator, St. Vincent de Paul Director Terry McDonald, and Newood Manufacturing.

Michael Dubick's award was presented by Eugene School District 4J board member Jim Torrey, who praised Dubick's unfailing commitment to "give back to the community." Dubick, a retired teacher and administrator in the 4J District, was cited for his work ethic and attention to detail. His willingness to serve has benefited the kids with whom he has worked in the schools, and has resulted in efficient city government, a high quality community college and a world class transit system. Torrey added that "his talent and energy continue to make this a better place."

In presenting former Lane County Administrator Bill VanVactor with LCOG's Outstanding Public Employee Award, Lane County Commission Chair Faye Stewart noted VanVactor's distinguished 30-year career in service to county government. He was praised for his skills as an attorney and administrator, and for his diplomacy. He provided a "steady hand and thoughtful guidance" through challenging times, Stewart said.

Terry McDonald, Director of St. Vincent de Paul Society of Lane County was given LCOG's 2007 Outstanding Citizen Award by Eugene Water and Electric Board member and immediate past Chair of the LCOG Board of Directors, Patrick Lanning. McDonald was praised for his dedication and commitment to people in need and his many contributions to the well-being of the region. He is "one of Lane County's greatest treasures," Lanning said.

Also a recipient of recognition at this year's dinner was Newood Display Fixture Manufacturing Company which received the Regional Award of

Merit for Economic Enhancement from Jack Roberts, Executive Director of Lane Metro Partnership. The award recognized Newood's contributions to the community and for being "an example of a suc-



cessful, environmentally sensitive business."

See APPRECIATION DINNER page 6

Welcome Back Mark Shrives, Creswell City Administrator

Lane Council of Governments would like to extend a "Welcome Back" to Mark Shrives, Creswell City Administrator. In May 2006, Mr. Shrives resigned to take a one-year post in Abuja, Nigeria with the Economic Community of West African States after being Creswell's City Administrator for approximately 3 years. Upon his return in early May 2008, Mr. Shrives will again serve as City Administrator for at least another 3 years. Welcome back. Mark!

The United Front team receiving the award for 2007 Outstanding Intergovernmental Team.



LANE COUNCIL OF GOVERNMENTS

REGIONAL FOCUS SPRING 2008

STAFF PROFILE



Bob DenOuden SENIOR ANALYST APPLIED GIS AND DATA SERVICES

Bob joined LCOG in December 2001. He is currently a Senior Analyst with the Applied GIS and Data Services group. In this role, Bob has served as project manager on a diverse set of technical projects for numerous clients. Examples of projects Bob has managed include designing and implementing a data warehouse for EWEB's drinking water source protection program, developing a GIS database for the region's 911 emergency dispatch system, and providing demographic data updates to numerous travel demand models used by LCOG in regional transportation studies.

See STAFF PROFILE page 5

A (Brief) Tale of Four Cities

Outside of Portland and its suburbs, Oregon contains four "second tier" urban enclaves; Eugene-Springfield, Salem-Keizer, Medford-Ashland, and Bend. These four urban areas exhibit many geographic, economic, and demographic similarities as well as notable differences. This community snapshot explores a number of these characteristics through an examination of recently released Census Bureau American Community Survey (ACS) data¹.

Bend – Boom Town: Located near the center of the state on the eastern edge of the Cascade Range where the high desert begins, Bend is arguably Oregon's most scenic city. It is also Oregon's fastest growing city over the past two decades and was the sixth fastest growing city in the United States in 2005. Not incorporated until 1905, in 1990 Bend had a population of 20,469 people and was Oregon's 14th largest city. By 2007 Bend's population was up to 77,780 making it Oregon's 7th largest city, just below Beaverton and edging out Medford. Much of Bend's growth has been attributed to so called "amenity migrants" seeking the enhanced quality of life available in sunny central Oregon. Those migrants, many with income sources that are not reliant on local conditions. have created a boom in construction jobs and other services to support the newcomers. With the nearby Mt. Bachelor Ski Area and numerous destination golf resorts surrounding it, Bend has a national reputation as an active playaround. Bend has the highest household and per capita income of the four cities profiled as well as the highest median house value.

Medford-Ashland – Arts Town: Just north of the California border in the Bear Creek-Roque River Valley lies the Medford-Ashland metropolitan area. Though not quite as fast growing as Bend, the Roque Valley has seen significant in-migration, largely as a result of its proximity to California and its own set of amenities. Warmer and drier than the damp Willamette Valley, the historic Rogue Valley boasts scenic views of Cascade and Siskiyou peaks, Southern Oregon University, a nearby ski hill at Mt Ashland, and world class performing arts in Ashland's Oregon Shakespeare Festival and Jacksonville's Britt Music Festivals. The total population for the urbanized area of Medford-Ashland was 140,676 in 2006.

Salem-Keizer – Capitol City: As Oregon's capitol city region, Salem-Keizer is quickly becoming part of the greater Portland metropolitan area. Among the four cities profiled, it is the most affected by recent dramatic changes in ethnicity in Oregon (and the West in general) with a surging Hispanic population. The cities of Salem and Eugene have battled for the distinction of being Oregon's second largest for many years, with Eugene taking over this honor in 2007. The Salem-Keizer urbanized area had a population of 225,188 in 2006.

Eugene-Springfield – College Town:

Home of the University of Oregon, Eugene-Springfield is Oregon's second largest metropolitan area. It has seen relatively slow growth since the 1990s after losing population for much of the 1980s timber downturn (which followed a population boom during the 1970s). Eugene-

See FOUR CITIES page 7

Corvallis and Albany are relatively close in population to this group of four cities, but neither meets the threshold population of 65,000 to be included in the ACS profiles.

Team Springfield and City of Eugene Kick Off New Regional Graffiti Reporting Center

Team Springfield (City of Springfield, Willamalane Parks, and Sprinafield Utility Board) and the City of Eugene hired LCOG to design and host a graffiti web application in order to document and report on graffiti incidents as well as inform sound graffiti deterrence, prosecution, and abatement policies and practices. The application has a public web interface (graffiti. Icogweb.org) that will allow anyone to anonymously report an incident of graffiti and to upload a picture (if they have one) of the graffiti. The three partner agencies can login to review these public reports as well as submit their own reports. The application is primarily intended to help the Public Works departments prioritize and respond to all graffiti incidents but it will also be available to the City of Springfield and City of Eugene police departments to develop cases against prolific "taggers." The partners chose

LCOG, in part, because of its ability to integrate this application with the Regional Land Information Database (RLID). When graffiti incidents are associated with a known address in RLID, it then becomes very easy to map those incidents, group them by how close they are to a particular address and do additional spatial analysis of those incidents. The application is currently in development but will probably be implemented and made available to the public by summer.

ed M		6837
M Drietz		
		Page 2 2
Address, 3 station	City Photos	Printed?
PERSOND HAY	Ducese C	
140	Topese 0	
160	Eugene II	
th and Madace	Degene E	
he re	Eugene E	
lere .	Signer E	
l oper a	Eugene E.	
Lagana	Eugene E	
Logaria	Degene E	
Late	Eugene E	
a upartica	Togete U	
liera	Eugete 0	
tara .	Eugene E	
ten .	Dupana E	
Nora.	Eugene d	
the second s	digene 0	
lare	Eugens E	
tare .	Sugara E	
the second s	Digen (
tera .	-	
		Perso 2 4 1

LCOG's Applied GIS and Data Services Plans for a Busy Spring

Previously referred to as "Information, Research, and Analysis", LCOG's Applied GIS and Data Services group has been reorganized to better integrate GIS into LCOG's traditional role as a one-stop data source for information on population, demographics, maps, and other information relevant to the Lane County region. Current activities include:

- A revised Regional Trends document to be published this spring.
- Coordination of GIS updates to improve local 2010 Census data as part of the Census Bureau's Local Update of Census Addresses (LUCA) program.

- Developing an updated GIS-based countywide employment data set.
- Finalizing a new tool to provide current population estimates for any custom geographic area.
- Continuing to provide quality custom data and mapping services.

For more information, please contact Bob DenOuden at (541) 682-6516 or bdenouden@lcog.org.

From STAFF PROFILE page 4

Bob received his BS in mathematics from the University of Oregon in 1988 and spent seven years as a software test manager at Microsoft before leaving to pursue his Masters degree in geography at the University of Idaho. After graduating in 1998 he joined Thurston Regional Planning Council in Olympia as a transportation planner and data manager and then went to Lizardtech in Seattle to be their geospatial product marketing manager in 2000.

Bob is currently developing a set of hydrologic models of the McKen-zie River watershed for EWEB while managing the local data preparations for Census 2010, contributing to numerous transportation modeling and GIS projects, and seeking out exciting new opportunities to capitalize on LCOG's excellent technical staff.

Bob can be reached at (541) 682-6516 or bdenouden@lcog.org.



LANE COUNCIL OF GOVERNMENTS

Park Place Building

Lane Council of Governments recently purchased the Park Place Building, formerly known as the Aster Building, on Willamette between 8th Avenue and Broadway. The building has five floors with about 57,000 square feet of rentable space and a price of \$6.34 million. The fourth and fifth floors are similar in size to the space that LCOG currently occupies in the Wells Fargo Building. LCOG plans to move its Wells Fargo offices to these floors when a replacement tenant is secured for the Wells Farao space. The lower three floors are leased or available to lease for retail and office space.

After 62 years of leasing space, LCOG will have a permanent home. The revenue from the retail and commercial leases in the building will help pay the mortgage debt and ongoing operating expenses so that LCOG office space costs in the new offices will be very similar to the current lease expense in the Wells Fargo Building. Principal payments on the debt will start at about \$75,000 a year, so after See PARK PLACE page 12

Demographic Information

2006 Needs Assessment of Lane County Seniors and Persons with Disabilities

- In 2000, there were 42,954 seniors (65+) in Lane County, which was 13.3% of the total population. According to the 2005 American Community Survey, there were 44,675 people 65+ in Lane County, which was 13.6% of the population. By the year 2015, the Lane County 65+ population is projected to be 59,560, or 16% of the population.
- Overall, Lane County has a slightly higher percentage of people age 65+ than the State of Oregon or the nation.
- Nearly 16%, or 35,132, of Lane County residents between the ages of 16-64 have some form of a disability. Seniors age 65+ had a greater percentage of individuals reporting a disability, at almost 42%. In total, Lane County had a higher percentage of residents (17.4%) reporting a disability than the statewide average (15%).
- The most frequent primary diagnoses for S&DS' younger disabled community-based, long-term-care clients are neurological, musculoskeletal, psychiatric, and cardiovascular

From APPRECIATION DINNER page 3

The "United Front," a twenty-year consortium of public jurisdictions in Lane County, was honored as the year's Outstanding Intergovernmental Team. The participating governments within the United Front were praised for a collaborative and highly coordinated approach to advocacy at the federal level. The award was presented by Cynthia Pappas, Executive Director of Planned Parenthood of Southwestern Oregon and former Springfield Assistant City Manager. She noted that this joint venture was highly regarded by members of Oregon's congressional delegation impairments. The most frequent primary diagnoses for senior clients include cardiovascular, musculoskeletal, psychiatric, and neurological disorders.

- Based on the 2005 American Community Survey, 16% of the residents of Lane County live in poverty. Of those 65+ years of age, 4.5% are low income. This is a significant decline from 2000 where 7.5% of all seniors in Lane County were at or below the poverty level. However, it is higher than the statewide average of 1.2% for people over 65 years of age.
- In contrast, the majority of S&DS clients, both seniors and people with disabilities, live at or near the poverty level.
- The percentage of minority clients in S&DS' caseload appears to be lower than the county average, when compared with Census data. However, it must be noted that Census data are not age specific, and many of S&DS' clients are over the age of 60.

and had resulted in over \$200 million in federal support for regional projects. Current United Front participants include the Cities of Eugene, Springfield, Coburg, and Cottage Grove, Lane County, Lane Transit District, Willamalane Park and Recreation District, and Springfield School District 19.


LCOG's Appreciation Dinner, presided over by Greg James, Willamalane Board member and LCOG Chair, also included the presentation of the agency's 2007 LCOG Annual Report.

LANE COUNCIL OF GOVERNMENTS

Sharing in the Dream — 10th Annual Martin Luther King Jr. Day

Staff from Senior & Disabled Services participated in the $10^{\rm th}$ Annual Martin Luther

and legacy of Dr. Martin Luther King Jr. As is customary, the celebration focused on essays,



King Jr. Day at Springfield Middle School on January 21, 2008. Approximately 400 people of all ages attended the event to honor the life ry, the celebration focused on essays, poems, arts, and singing of students who submitted nearly 600 entries about the life of Dr. King. There was plenty of great food and time for the

> attendees to visit the various informational tables at the event. S&DS staff provided information about its services.

For additional information about this event or to discuss other ethnic outreach projects, please contact Patti Little,

S&DS Contract Manager/Planner at (541) 682-4137 or plittle@lcog.org.

PSCC 2008 Report Card on the Criminal Justice System in Lane County

The 2008 PSCC Report Card and a more detailed Report Card Data Book are available on the Community Safety page of the LCOG website: www.lcog.org/lgs/safety.html.



Hard copies can be obtained by calling Susan Sowards, LCOG Principal Planner, (541) 682-7493.

From FOUR CITIES page 4

Springfield does not have the attractive setting and climate of Bend (or even Medford-Ashland), but it has seen its economy diversify away from timber products since the 1980s and has benefited from growth in the University, medical services, and nearby manufacturing activities. In 2006 the Eugene-Springfield urban area was home to an estimated 236,543 people.

To view the complete document, go to LCOG's web site at http://www.lcog.org/lgs/ira.html and scroll down to Population and Demographic Data

Summary of Selected ACS Characteristics for 2006

	Bend	Medford- Ashland	Eugene- Springfield	Salem- Keizer
Total urban area population in 2000	57,525	128,780	224,049	207,229
Total urban area population in 2006	74,002	140,676	236,543	225,188
Average annual growth rate 2000-2006	4.77%	1.54%	0.93%	1.44%
Individual/Household Characteristics				
Median age or residents (years)	35.2	36.7	35.2	34.6
Total households	30,979	58,507	97,531	82,505
Average household size	2.37	2.38	2.32	2.62
Average family size	2.88	3.02	2.9	3.2
Median household income (dollars)	\$50,115	\$39,549	\$40,592	\$44,884
Per capita income (dollars)	\$25,797	\$22,372	\$21,993	\$20,543



Over 900 volunteer efforts made a difference in the lives of others and demonstrated a community that cares. Preliminary reports indicate that 64% of the quests in attendance were male and 36% were female; 68% were single and 32% were families; 79% (1 out 5) were employed but homeless and 21% were unemployed and homeless. 80% of the quests were receiving food stamps and 26% were either SSI or SSD. 48% of the quests had health concerns. Significant numbers said they became homeless when they developed a chronic illness.



Information was translated into French for a family from Haiti, who recently relocated to Lane County (by Senior Connections Supervisor Paula Gourley)

Project Homeless Connect

Project Homeless Connect is a nationwide movement to increase access to services for homeless people and to engage local communities in finding a solution for homelessness. On February 7, 2008 the second annual "Lane County Project Homeless Connect" convened. Volunteers were connected with 1,158 homeless and vulnerable people with social, legal and medical needs at the Lane Co. Events Center. This incredible community outreach event helped 151 more people this year than in 2007. The one day event involved 281 service workers from social service agencies, city, and county volunteers. The various social services included legal, medical, profit and non-profit agencies. In addition there were 621 community volunteers who worked countless hours to make this event an enormous success. Senior & Disabled Services represented three tables in the "Social Services" section with six fulltime staff assisting 84 clients. Those visiting S&DS booths were given Information & Referral regarding Title XIX

> programs, the Older American Act's programs, OHP and Oregon Prescription Drug Program (OPDP) which resulted in 15 new enrollments. In addition 10 intake interviews for food stamps and medical were completed. Samuel Rutledge, Eligibility Specialists states, "It was enlightening to see so many of the area's social ser-

vices agencies really working together to solve clients' issues. I loved being a part of that kind of cooperation, and I hope we can bring that spirit of community interconnectedness back into the workplace on more of a day-to-day basis."

Two of the S&DS staff provided Spanish and French translation to those homeless quests who accessed the various services. In addition, two S&DS staff hosted a table representing the Lane County Vulnerable Population Disaster Preparedness (VPDP) Coalition. At the table 350 whistles/flashlights packaged in plastic bags along with written material regarding shelter and places to obtain food and medical treatment were distributed. An informal disaster preparedness survey was conducted and according to Becky Strickland, Program Supervisor and Patti Little, Associate Planner/Contract Manager, "the overwhelming number of homeless people interviewed felt they are better prepared for a disaster than homeowners or renters. According to Little and Strickland, "people who face homelessness experience emergencies daily and are planning and re-planning for their basic needs such as food & shelter"

Comments from LCOG Senior and Disabled staff regarding their experiences at Project Homeless Connect was summarized by Susan Roberts, Lead Eligibility Specialist, "I thought it was an amazing experience. The shear scope, number and experience represented by agencies and services there was unbelievable. The Homeless Connect was a wonderful way to get services to a very vulnerable and, often hard to connect with, population. I hope to continue being a part of this."



RLID Development Team News

Comp Sales Tool for Commercial

Properties: Following the successful release of the Residential Comp Sales application last spring, the RLID team responded to RLID user needs by developing an additional tool for deriving comparable sales data on commercial properties. The Commercial Comp Sales tool was released in October 2007, and has been well-received by RLID users. For detailed information on this new tool, go to the "Comp Sales Search" link on the RLID home page after logging in.

RLID v2 on Target for Late Summer

Release: RLID is being rebuilt from the ground up! The Development Team has been working hard to meet our goal of a late summer 2008 release date.

Some very useful enhancements will be included in the initial phase, such as more powerful property and deed search queries, improved navigation, and reports that are easier to read and more visually appealing. Future plans include new functionality, new reports and subscriber customization features.

At a start of the start of the

There is still time to make your voice heard if you have ideas about new features or data you'd like to see in v2. Please contact Sherry Giglia at 682-4495 or sgiglia@lcog.org.

Spring 2008 Regional Orthophotography Project Underway:

Several local agencies including the cities of Eugene, Springfield and Cottage Grove as well as EWEB, EPUD, Lane County and LCOG are jointly participating in acquisition of new spring 2008 color orthophotography.

Orthophotography, derived from aerial photos and adjusted for spatial accuracy, reduces the distortion inherent in aircraft movement and shifting camera angles. The end result is aerial imagery that can be used for reliable measurement of bearings, distances and area, as if the images were an actual map.

The previous ortho flight was flown in the spring of 2004. Comparison of the two sets of images will provide valuable information to local agencies and planners about the pace of development and changing landuse patterns. It will also provide

critical data for a wide range of engineering and mapping projects in the region.


Final orthophoto data and products will be delivered to the participating agencies this summer.

High-resolution orthophotos from 2004 show a high level of detail on the ground.

It's How We Get There That Matters— A Citizen's Guide to Transportation Planning

The Citizen Advisory Committee for the Central Lane Metropolitan Planning Organization designed this guide for those who may not be familiar with the world of transportation planning. Original artwork by local student

Michelle Yockelson and by local artist Susan Applegate along with historic



photos help bring planning concepts to life and instill them with the unique qualities of the region.

To view the guide online, visit www.thempo.org. Copies are available free of charge. LCOG can provide copies for you or your organization to distribute to the public, members of organizations, at public information counters, or to hand out at community events. Please contact LCOG, (541) 682-4283 or mpo@lcog.org for copies.

PAGE 9

LANE COUNCIL OF GOVERNMENTS

New Coordinators at Four Senior Meals Program Sites

The Senior Meals Program boasts a remarkable record of staff retention. Staff generally report very high job satisfaction because of the direct Marcia Scalise was selected as the Meal Site Coordinator in Junction City last March. Marcia and her husband, New Orleans natives, moved



Jim Broughton (Coburg), Marcia Scalise (Junction City), Catrina Davis (Oakridge), Kindra French (Cottage Grove)

Jim Broughton decided to come out of retirement one day a week to try to encourage more of his neighbors to get involved in the Senior Meals Program. and visible connection between the work they do and the positive results for both the volunteers who help and the people who participate. Occasionally though, staff do retire or need to make a change. In the past 18 months, the Senior Meals Program has filled meal site positions in Cottage Grove, Junction City, Coburg and Oakridge.

Jim Broughton signed on as the Coburg Senior Meals Coordinator in October, after Betty Bayse's retirement. He has a long history in Coburg, serving on the City Council four terms and as Mayor three terms between 1962 and 1984. He retired in 1994 after owning and operating a bed and breakfast in Port Townsend, WA and returned to Coburg. He decided to come out of retirement one day a week to try to encourage more of his neighbors to get involved in the Senior Meals Program. New Orleans natives, moved to the area to be near their daughter shortly after Hurricane Katrina. The community has opened their hearts and arms to help them start over and Marcia enjoys seeing her 4-year-old granddaughter often. "I love my job. The

Catrina Davis started work-

seniors are just interesting and uplifting," she says.

ing as the Oakridge Meal Site Coordinator in November. She moved to Oakridge earlier in the year to be near family and to enjoy the outdoor opportunities. She avidly pursues trail running, mountain biking, kayaking and hiking when she feels lazy. Catrina loves her job because she enjoys the wisdom, knowledge and sense of humor of the participants.

Kindra French assumed the Coordinator position in Cottage Grove following the retirement of Sharon McClintic in November 2006. She wanted to work part-time so she could spend more time with her family. She loves her job because she sees the difference the Senior Meals Program makes in peoples' daily lives. She is inspired by the interesting variety of older people who use the program.

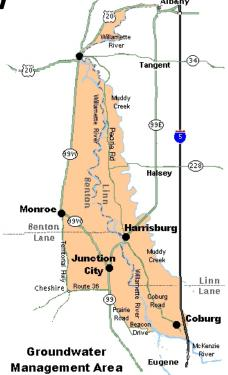


Southern Willamette Valley Groundwater Management Area Named a Groundwater Guardian Community

The National Groundwater Foundation has recognized the Southern Willamette Valley Groundwater Management Area (GWMA) as a Groundwater Guardian Community for the second year in a row. The Groundwater Foundation is a national nonprofit organization dedicated to educating and motivating people to care for and about aroundwater. The GWMA is a 230-squaremile area within three counties in the Valley, stretching from just north of Eugene to Lebanon. The area was declared a Groundwater Management Area by the Department of Environmental Quality because of high nitrate levels in groundwater. Groundwater is the drinking water source for nearly all of the 21,000 residents in the GWMA. Protecting this resource requires local jurisdictions, farmers, business owners, and residents to identify risks and manage and reduce them accordingly.

In 2006, the region was recognized as a Groundwater Guardian Community for the development of an Action Plan to reduce nitrates in groundwater. LCOG prepared the Action Plan based on the recommendations of the state appointed GWMA Committee, a fifteen member group representing the diverse interests in the region. The Action Plan recommends about 60 voluntary strategies spread across the land uses, to protect groundwater in the region.

Sponsoring and conducting Farm Chemical Collection Events in Lane County generated recognition as a Groundwater Guardian Community for 2007. A survey conducted by Oregon State University Extension Service of over 700 growers in the Upper Willamette Basin, found that thousands of pounds of obsolete agricultural chemicals remain on farms. The Farm Chemical Collection Events offered farmers free collection and safe disposal of obsolete, unused, and unwanted chemicals that pose a threat to both ground and surface water. A total of 126 growers disposed of nearly 90,000 pounds of materials which are now resting safely in a hazardous waste landfill. Materials collected included pesticides, fertilizers, waste oil/ fuels, and other agricultural chemicals. Pesticides made up the largest portion of nearly 25 tons (49,000 pounds). This event was so successful that we have applied for a grant to also do this program in Linn and Benton Counties.



Join OPI and over 400 professionals in planning and related fields to discuss issues facing our individual and shared communities! The 2008 Oregon Planning Institute (OPI) will be September 10-12 (Wednesday-Friday) at the University of Or-

ΡI

ANNING

ORFGON



egon Lillis Business Center. This year's theme is **Sparking A Current of Change**. Charles Jordan former Director of the Portland Bureau of Parks and Recreation and

current Board Chairman for the Conservation Fund will present the keynote. Conference details and updates can be found at www.lcog.org/opi. Stay tuned!

LANE COUNCIL OF GOVERNMENTS

PAGE 11

Council of Governments on a quarterly basis. An electronic version is available in PDF format at www.lcog.org/rfnews.html. Editors: Colene Doll Sarah Finney Theron Roe Design/Layout Sarah Finney **Contributing Authors:** Jeff Cook Bob DenOuden Sherry Giglia Sandy Karsten George Kloeppel Jeff Krueger Patti Little Becky Strickland Bob Swank

The **REGIONAL FOCUS** is published by Lane

Kathi Wiederhold Send comments, requests, or address changes to: LCOG Regional Focus, 99 E. Broadway, Suite 400 Eugene, OR 97401-3111 (541) 682-4072 or sfinney@lcog.org

Denise Walters

From PARK PLACE page 6

ten years, instead of having just paid the expense to lease office space, LCOG will have increased its equity in the building by almost \$1 million.

LCOG plans to spend about \$1,000,000 to improve the two floors for its occupancy. Improvements will include a larger meeting room on the fifth floor to accommodate public meetings and much more window space for offices. The overall building design provides flexibility for different size offices, and can accommodate future growth for LCOG or and other governments that need downtown office space.

The schedule for improvements for the new LCOG offices started the week of February 18

with the issue of an RFP for a general contractor to manage the construction of the improvements. The improvements should be completed by the end of July so that LCOG can move into the new offices by September 1. However, this schedule requires that another entity will decide to occupy the LCOG Wells Fargo space. If another tenant does not lease the Wells Fargo space, this schedule will be delayed several months.

This new building is a good fit for LCOG's long term space requirements and financial goals.

